

South Ridge Fire Road & CEQA Public Comment

Quarry County Park

Introduction

- Information to be shared tonight
- County Parks CEQA document & comment period
- South Ridge Fire Road
- CAL FIRE representative
- Fuel Reduction



South Ridge Fire Road Project

anada

- Rationale
- Background
- Master Plan

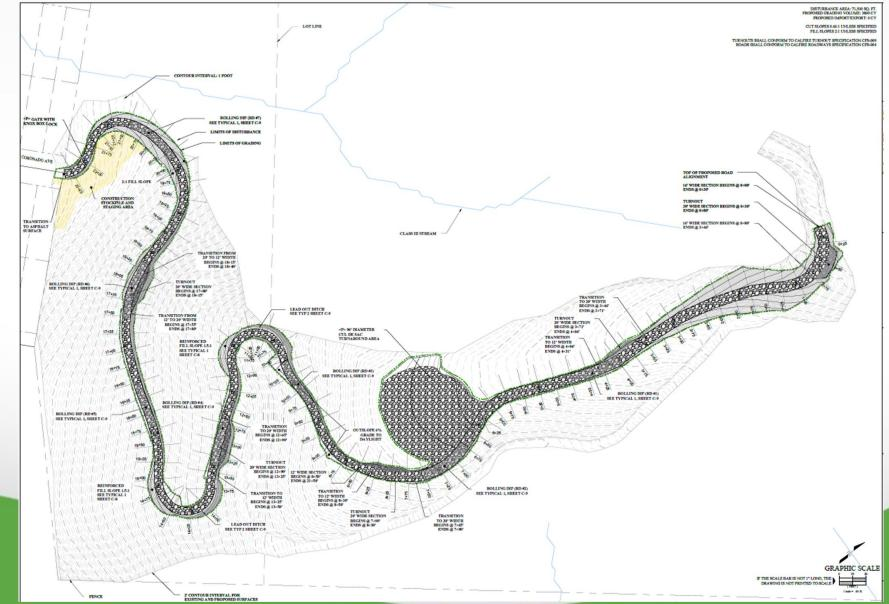


Source: Esri, DigitalGlobe, GeoEye, Earthstar Geog USDA, USGS, AeroGRID, IGN, and the GIS User C

Design

- Width
- Length
- Surface material
- Turnouts & turnarounds
- Slope & grade







Road Drainage and Erosion

- Drainage features
- Slope stability
- Road maintenance



Tree Removals


- Quantity
- Condition
- Species





Construction Activities

- Neighborhood roads
- Noise
- Dust/air quality





Project next steps

- CEQA
- CDP
- Construction contracting
- Grading window
- Construction timing

County of San Mateo Planning and Building Department


INITIAL STUDY ENVIRONMENTAL EVALUATION CHECKLIST (To Be Completed by Planning Department)

- 1. Project Title: Quarry County Park Wildfire Reduction and Visitor Serving Projects
- 2. County File Number: PLN 2022-00125
- 3. Lead Agency Name and Address: San Mateo County 455 County Center, 4th Floor Redwood City, CA 94063



Future Activies

- Fuel reduction
- Routine maintenance
- Ingress/egress
- Recreation





Additional Info on CEQA Document

- Expansion of wildfire fuel reduction
- Environmental impacts assessment
- Seeking comment on accuracy of the assessment

